Prell, W.L., Wang, P., Blum, P., Rea, D.K., and Clemens, S.C. (Eds.) *Proceedings of the Ocean Drilling Program, Scientific Results* Volume 184

# DATA REPORT: DIATOM RECORDS OF ODP SITE 1143 IN THE SOUTHERN SOUTH CHINA SEA<sup>1</sup>

Jun Lu,<sup>2</sup> Muhong Chen,<sup>2</sup> Rujian Wang,<sup>3</sup> and Vladimar S. Pushkar<sup>4</sup>

## ABSTRACT

Diatoms from Ocean Drilling Program Leg 184 Site 1143 in the southern South China Sea were analyzed for this paper. We found that diatoms are barren or scarce from 27.94 to 304.04 meters below sea-floor. The intervals with age-diagnostic species indicate a middle Miocene age from 472.18 to 469.98 mcd, a late Miocene age or younger at 389.42 mcd, and a late Pliocene to Holocene age from 26.7 to 0.0 mcd.

# INTRODUCTION

The diversity and levels of bioproductivity in the equatorial Pacific Ocean are among the highest found anywhere on the globe today. The area is thought to be responsible for 50% of new global bioproduction (Chavez and Barber, 1987). Such high levels of bioproduction consequently lead to a high rate of pelagic sedimentation that may have the potential for providing high-resolution records of temporal and spatial change in the equatorial Pacific Ocean. The high level of primary production within the upwelling region of the area is likely due to the abundance of phytoplankton. Diatoms are among the most abundant aquatic organisms, and the resistance of their siliceous frustules to dissolution has led to their preservation over large areas of the ocean floor.

The South China Sea (SCS), situated in the southwestern Pacific Ocean region, is one of the largest marginal seas in the world and has been of increasing interest to marine scientists. Previous work in the

<sup>1</sup>Lu, J., Chen, M., Wang, R., and Pushkar, V.S., 2004. Data report: Diatom records of ODP Site 1143 in the southern South China Sea. *In* Prell, W.L., Wang, P., Blum, P., Rea, D.K., and Clemens, S.C. (Eds.), *Proc. ODP, Sci. Results*, 184, 1–9 [Online]. Available from World Wide Web: <http://www-odp.tamu.edu/ publications/184\_SR/VOLUME/ CHAPTERS/212.PDF>. [Cited YYYY-MM-DD] <sup>2</sup>South China Sea Institute of

Oceanology, The China Academy of Sciences, Guangzhou 510301, People's Republic of China. Correspondence author: jlu@scsio.ac.cn

<sup>3</sup>Laboratory of Marine Geology, Tongji University, Shanghai 200092, People's Republic of China.

<sup>4</sup>Pacific Institute of Geography FEB RAS, Vladivostok, 690041, Russia.

Initial receipt: 12 September 2001 Acceptance: 16 July 2003 Web publication: 5 July 2004 Ms 184SR-212

SCS mainly focused on the changes in surface water paleotemperature, paleosalinities, paleoprodution, and carbonate cycles in the late Quaternary (Wang and Wang, 1990; Wang et al., 1995; Chen et al., 2000; Tu et al., 2000). A few diatom studies were related to surface sediment diatoms in the SCS (Wang et al. 1988; Yu and Zhang, 1989; Lu, 1999, 2001). In addition, a few studies dealt with diatom biostratigraphy and the paleoenvironment, especially in the southern SCS. In this report, we present the diatom biostratigraphy and proxies for paleoupwelling at Site 1143.

# **METHODS**

Site 1143 (9.362°N, 113.300°E) was drilled during Ocean Drilling Program (ODP) Leg 184 in the southern SCS in a water depth of 2772 m (Fig. F1). The sediment thicknesses were 400 m in Hole 1143A, 258 m in Hole 1143B, and 500 m in Hole 1143C.

A total of 410 samples were investigated. Sample intervals were 0.2 m above 23.6 meters composite depth (mcd) and averaged 0.5 m from 23.7 to 95.3 mcd. One sample was taken per 9.6 m from 94 to 290.1 mcd, and one sample was taken per 1.5 m from 290.1 to 513 mcd.

Every sample was dried, weighed to yield 1 g, and then treated with 10% hydrochloric acid to remove the calcium carbonate. The acid was removed with deionized water; 10% hydrogen peroxide was added; and the sample was boiled for 30 min to remove organic matter, cleaned, and dried. Diatoms were concentrated in a heavy liquid with a density of 2.4, and the heavy liquid was removed by rinsing with deionized water. The concentrated diatoms were then spread on a 20 mm  $\times$  20 mm coverslip, dried on a hot plate, and mounted in Canada balsam.

More than 200 specimens were counted and identified at a magnification of 600×, and a smaller number of specimens were identified at 1000×. The entire microscope slide was scanned if diatom specimens were absent or numbered <200. Identification of marker species for the stratigraphy is based on Akiba and Yanagisawa (1986) and Schrader (1973). Biostratigraphic zones were selected from Barron (1985a, 1985b) (Fig. F2). A total of 150 species from 55 genera were identified. The abundance of each species and the total abundance of diatoms for every sample are listed in Table T1 and are shown in Figures F3 and F4.

# RESULTS

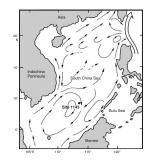
#### **Diatom Biostratigraphy**

183 samples had abundant diatoms, mainly consisting of pelagic and neritic species with few benthic species. The usefulness of the diatom stratigraphy is limited because marker species are rare in many samples, and many other samples are barren of diatoms, particularly between 26.7 and 389 mcd.


Three intervals contain age-diagnostic species:

1. Two samples at 472.18 and 469.98 mcd contain low abundances of *Coscinodiscus yabei* (only at 472.18 mcd), *Actinocyclus moronensis, Coscinodiscus lewisianus,* and *Denticulopsis punctata* f. *hustedtii.* According to Barron (1985b), the ranges of the last three species overlap in the *C. lewisianus* diatom zone of the middle

**F1.** Location of Site 1143, p. 5.




F2. Diatom zonation, p. 6.




T1. Diatom abundances, p. 9.

**F3.** Relative abundance of dominant diatom species, p. 7.



F4. Diatom abundance, p. 8.



Miocene, whereas *C. yabei* has its lowest occurrence at or slightly above the *C. lewisianus* Zone. Because these species only occur in two samples and there is a 15-m barren interval above their occurrences, it is not possible to be certain of their true ranges at Site 1143. Therefore, we assign this narrow interval to middle Miocene.

- 2. The lowest occurrence of *Nitzschia marina* at 389.42 mcd indicates that the age of this sample is no older than the Subzone *Nitzschia porteri* B (Barron, 1985b), which is of late Miocene age. The next higher zonal marker, *Nitzschia miocenica*, was not found at Site 1143; therefore, we cannot constrain the age above this sample.
- 3. The interval from 26.7 to 0 mcd contains *Pseudoeunotia doliolus*, and the assemblage is dominated by *Azpeitia nodulifer*, *Cyclotella* spp., and *Thalassionema nitzschioides*. This interval may be correlated to the *Nitzschia reinholdii* to *P. doliolus* Zones, of late Pliocene to Holocene age, based on the range of *P. doliolus* (Barron, 1985b).

# ACKNOWLEDGMENTS

We thank Pinxian Wang for guidance and help and Zhimin Jian, Xin Su, and Lei Shao for their assistance in sampling. A careful review by Hui Jiang greatly improved this presentation. This research used samples provided by the Ocean Drilling Program (ODP). ODP is sponsored by the U.S. National Science Foundation (NSF) and participating countries under management of Joint Oceanographic Institutions (JOI), Inc. Funding for this research was provided by the Natural Science Foundation of China (no. 49999560), the Knowledge Innovation Project of the Chinese Academy of Science (grant no. KZCX3-SW-220), and the National Key Project for Basic Research (no. 2000078500).

### REFERENCES

- Akiba, F., and Yanagisawa, Y., 1986. Taxonomy, morphology and phylogeny of the Neogene diatom zonal marker species in the middle-to-high latitudes of the North Pacific. *In* Kagami, H., Karig, D.E., Coulbourn, W.T., et al., *Init. Repts. DSDP*, 87: Washington (U.S. Govt. Printing Office), 483–554.
- Barron, J., 1985a. Late Eocene to Holocene diatom biostratigraphy of the equatorial Pacific Ocean, Deep Sea Drilling Project Leg 85. *In* Mayer, L., Theyer, F., Thomas, E., et al., *Init. Repts. DSDP*, 85: Washington (U.S. Govt. Printing Office), 413–456.
- Barron, J.A., 1985b. Miocene to Holocene planktic diatoms. *In* Bolli, H.M., Saunders, J.B., and Perch-Nielsen, K. (Eds.), *Plankton Stratigraphy:* Cambridge (Cambridge Univ. Press), 763–809.
- Chavez, F.P., and Barber, R.T., 1987. An estimate of new production in the equatorial Pacific. *Deep-Sea Res. Part A*, 34:1229–1243.
- Chen, M., Tu, X., Zheng, F., Yan, W., Tang, X., Lu, J., Wang, B., and Lu, M., 2000. Relations between sedimentary sequence and paleoclimatic changes during last 200 ka in the southern South China Sea. *Chin. Sci. Bull.*, 45:1334–1340.
- Lu, J., 1999. Diatom assemblage in deep-sea surface sediments and its relation with environment in South China Sea. *Redai Hayang* [*Tropic Oceanol.*], 18:23–30. (in Chinese with English abstract)
- ———, 2001. Diatom distribution in surface sediments in the deep-sea area of the South China Sea. *Haiyang Dizhi Yu Disiji Dizhi [Mar. Geol. Quat. Geol.*], 21:27–30. (in Chinese with English abstract)
- Schrader, H.-J., 1973. Cenozoic diatoms from the Northeast Pacific, Leg 18. *In* Kulm, L.D., von Huene, R., et al., *Init. Repts. DSDP*, 18: Washington (U.S. Govt. Printing Office), 673–797.
- Tu, X., Zheng, F., and Chen, M., 2000. Paleoceanographic characters implied by core NS93-5 in southern South China Sea since late Quaternary. *Redai Hayang* [*Tropic Oceanol.*], 19:36–44. (in Chinese with English abstract)
- Wang, K., Jiang, H., and Feng, W., 1988. Diatom assemblages from surface sediments in the northern South China Sea and their relation with the environments. *Redai Hayang* [*Tropic Oceanol.*], 7:19–26. (in Chinese with English abstract)
- Wang, L., and Wang, P., 1990. Late Quaternary paleoceanography of the South China Sea: glacial interglacial contrasts in an enclosed basin. *Paleoceanography*, 5:77–90.
- Wang, P., Prell, W.L., Blum, P., et al., 2000. *Proc. ODP, Init. Repts.*, 184 [CD-ROM]. Available from: Ocean Drilling Program, Texas A&M University, College Station, TX 77845-9547, USA.
- Wang, P., Wang, L., Bain, Y., and Jian, Z., 1995. Late Quaternary paleoceanography of the South China Sea: surface circulation and carbonate cycles. *Mar. Geol.*, 127:145–165.
- Yu, J., and Zhang, Z., 1989. The relationship between diatom distribution in the sediment and the environmental factors in the central and northern parts of the South China Sea. J. Jinan Univ., 89:60–68. (in Chinese with English abstract)

**Figure F1.** Location of Site 1143 (9.362°N, 113.300°E), ODP Leg 184, in the South China Sea at a water depth of 2772 m.

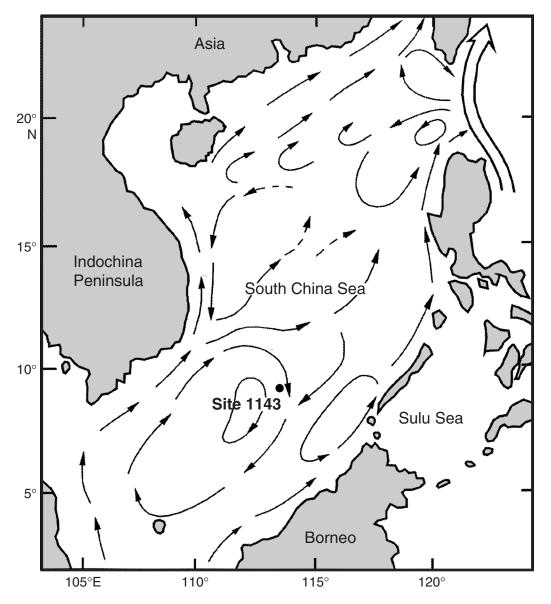
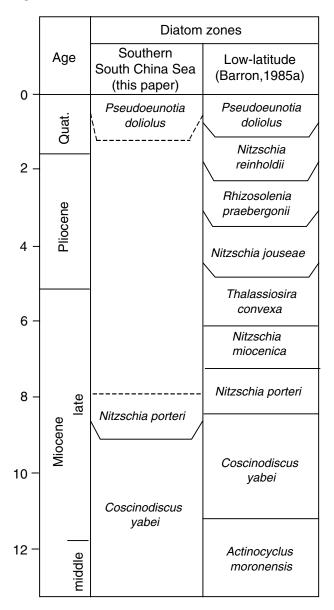


Figure F2. Diatom zonation.



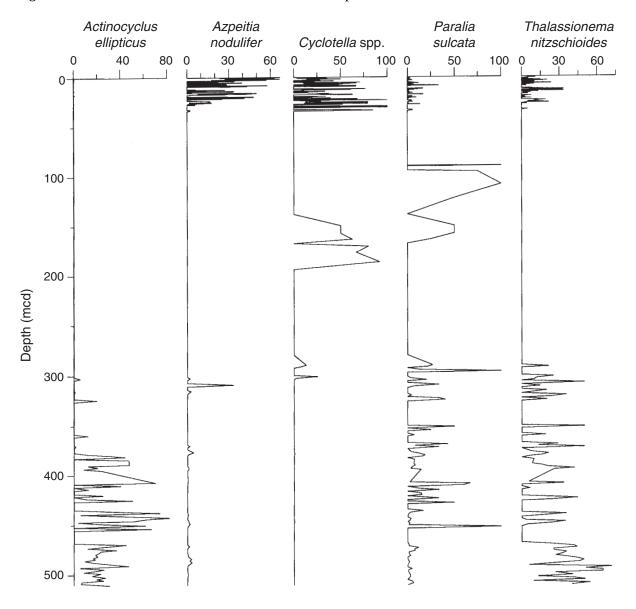


Figure F3. Relative abundance of dominant diatom species.

**Figure F4.** Diatom abundance. **\*** = after Wang et al. (2000).

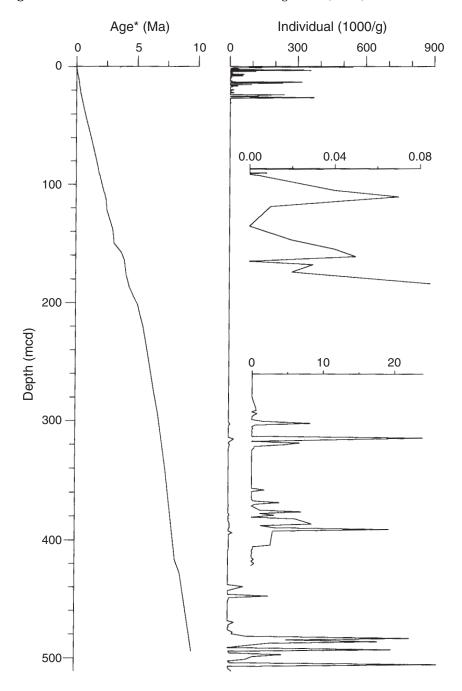


 Table T1. Diatom abundances, Site 1143. (This table is available in an oversized format.)